## **Ohio Wooster Innovation Park**

Wooster, Ohio 44691, USA. (JobsOhio Ref: 61)

Contact: Jonathan Millea AICP CEcD, City of Wooster Development Coordinator. P - 330.263.5250 | E - Jmillea@woosteroh.com



















#### Overview of Site

0 10111011 01 0110	
Site Address	Geyers Chapel Rd., Wooster, Ohio 44691
City / Zip	Wooster / 44691
County	Wayne
Owner	City of Wooster
Developable Acres	61.2
Max Contiguous Acres	61.2
Price Per Acre	\$35,000
Zoning	I-2, General Industrial
Former use	Farm Land
Date Available	Immediately

### Description

Wayne County's largest community-owned site, the Wooster Innovation Site offers 61.2 contiguous acres suited for industrial development. Featuring level topography, an industrial-grade road, and easy highway access, the site is divisible according to business needs, with Industrial I2 Zoning. The newest expansion to the City's largest employment center, notable neighboring businesses include Schaeffler Group, Daisy Brand, The Wooster Brush Company, and United Titanium. With due diligence studies complete, the shovel-ready site is ready to welcome business expansions to the City of Wooster, ranked #7 top Micropolitan in the USA by Policom, awarded as a Best Hometown by Ohio Magazine, and listed as a Best Place to Live by Money Magazine.

### Central Location In Northeast Ohio



## Due Diligence Studies & Reports

Phase I Environmental Report	Yes
Geotechnical Study	Yes
Wetlands Delineation	Yes
Archeological	Yes
Endangered Species Analysis	Yes

Please contact us for additional information.



ELECTRIC WATER

Provider	AEP Ohio	Provider	City of Wooster
Number of Lines	3	Number of Lines	2
Type of Feed	12 kV, 69 kV, 69 kV	Line Size	12 in
Excess Capacity	6MW	Pressure	65 PSI
Distance to Site	At Site	Excess Capacity	500,000 GPD
Redundant	No	Distance to Site	At Site
Cost/Time to Extend	N/A	Cost/Time to Extend	N/A

NATURAL GAS SEWER

Provider	Dominion East Ohio	Provider	City of Wooster
Line Size	6 in	Line Size	12 in
Pressure	80 PSI	Excess Capacity	1,500,000 GPD
Excess Capacity	Will Serve - Contact	Distance to Site	At Site
Distance to Site	At Site	Cost/Time to Extend	N/A
Cost/Time to Extend	N/A		

Site Access & Proximity

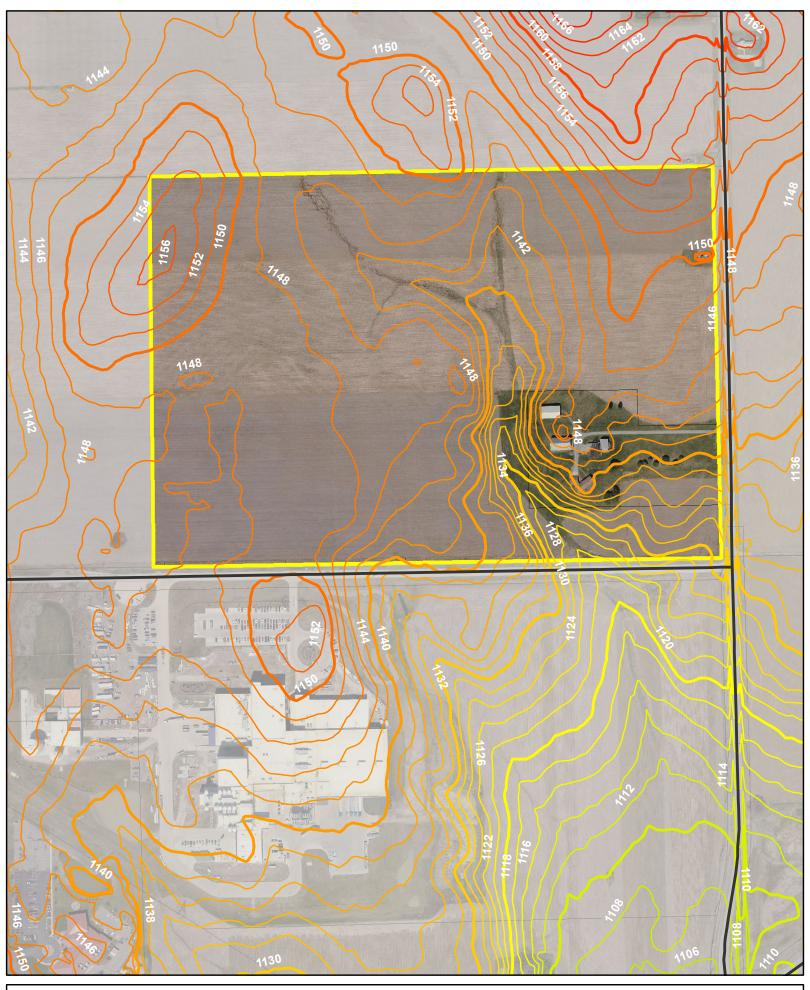
Nearest Highways	SR 585 (0.2 miles)
	US 30/250 (4miles)
	I-71S (31 miles)
	I-71N (14 miles)
	I-76E (20 miles)
	I-77S (30 miles)
Nearest Airports	CAK (38.5 miles / 43 mins)
	CLE (49.7 miles / 54 mins)
	CMH (101 miles / 96 mins)
Nearest Rail	WE (26 miles)
Intermodal	CN (20 miles)
	NFS (50 miles)
	CSX (60 miles)
Nearest Port	Cleveland Harbor (55 miles)

# Workforce & Community Support

Population within 50 minute drive	2,363,425
Workforce/Talent within 50 min drive	1,236,683
Percent of Wayne County workforce in manufacturing	30.5%
Community Support Available for projects with significant job creation and JobsOhio support.	CRA, EZ, TIF, Sales Tax Exempt., L-JCTC, Grant assistance.



The City of Wooster supports expansion projects with phased approvals and 24/7 access for permitting to speed construction schedules in order to meet critical timelines.





City of Wooster: Economic Development - GIS Topography

Hypsography: Listed

Floodplain: None



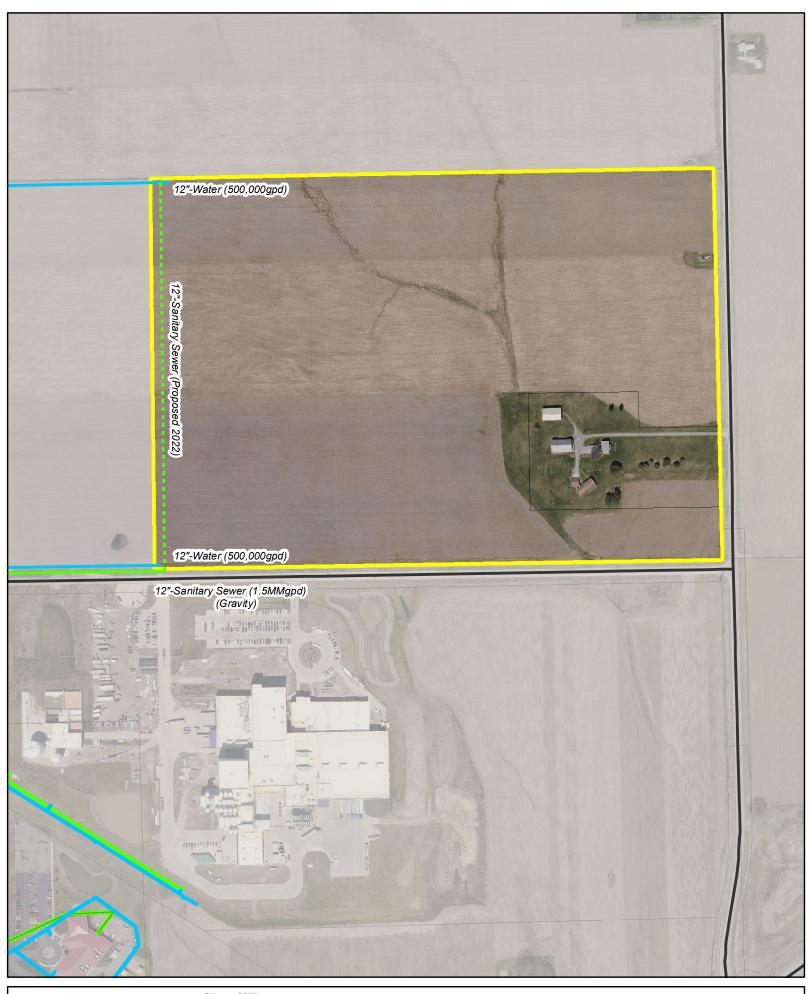


Wooster 1

City of Wooster: Econ. Dev. - GIS Utilities: Energy ELECTRIC:
Distribution
High Tension
Transmission

GAS:
DEO 4" Medium
DEO 6" Intermediate
DEO Intermediate







City of Wooster: Economic Development - GIS Utilities: Water

City Sanitary Sewer
Utility: Water Main



## **Ohio Wooster Innovation Park**

Wooster, Ohio 44691, USA. (JobsOhio Ref: 58)

Contact: Jonathan Millea AICP CEcD, City of Wooster Development Coordinator. P - 330.263.5250 | E - Jmillea@woosteroh.com



A Community of Innovation and a Community of Support















#### Overview of Site

Date Available

Overview of Site	
Site Address	Geyers Chapel Rd., Wooster, Ohio 44691
City / Zip	Wooster / 44691
County	Wayne
Owner	City of Wooster
Developable Acres	58
Max Contiguous Acres	58
Price Per Acre	\$35,000
Zoning	I-1, General Industrial*
Former use	Farm Land

**Immediately** 

#### Description

Wayne County's largest community-owned site, the Wooster Innovation Site offers 58 contiguous acres suited for industrial development. Featuring level topography, an industrial-grade road, and easy highway access, the site is divisible according to business needs, with Office/Limited Industrial I1 Zoning. The newest expansion to the City's largest employment center, notable neighboring businesses include Schaeffler Group, Daisy Brand, The Wooster Brush Company, and United Titanium. With due diligence studies complete, the shovel-ready site is ready to welcome business expansions to the City of Wooster, ranked #7 top Micropolitan in the USA by Policom, awarded as a Best Hometown by Ohio Magazine, and listed as a Best Place to Live by Money Magazine.

#### Central Location In Northeast Ohio

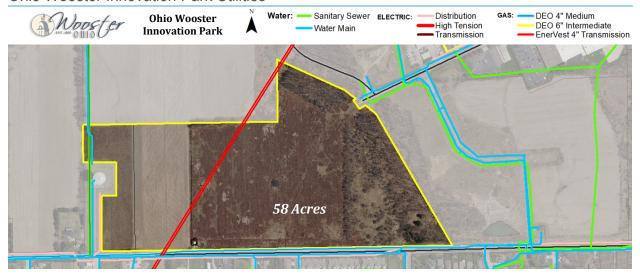


### Due Diligence Studies & Reports

Phase I Environmental Report	Yes
Geotechnical Study	Yes
Wetlands Delineation	Yes
Archeological	Yes
Endangered Species Analysis	Yes

Please contact us for additional information.

Data current as of 5/5/2021



ELECTRIC	WATER
----------	-------

Provider	AEP Ohio	Provider	City of Wooster
Number of Lines	3	Number of Lines	2
Type of Feed	12 kV, 69 kV, 69 kV	Line Size	10 in
Excess Capacity	6MW	Pressure	65 PSI
Distance to Site	At Site	Excess Capacity	500,000 GPD
Redundant	No	Distance to Site	At Site
Cost/Time to Extend	N/A	Cost/Time to Extend	N/A

# NATURAL GAS SEWER

Provider	Dominion East Ohio	Provider	City of Wooster
Line Size	6 in (Under Installation)	Line Size	8 in
Pressure	80 PSI	Excess Capacity	500,000 GPD
Excess Capacity	Upon Request	Distance to Site	At Site
Distance to Site	At Site	Cost/Time to Extend	N/A
Cost/Time to Extend	N/A		

# Site Access & Proximity

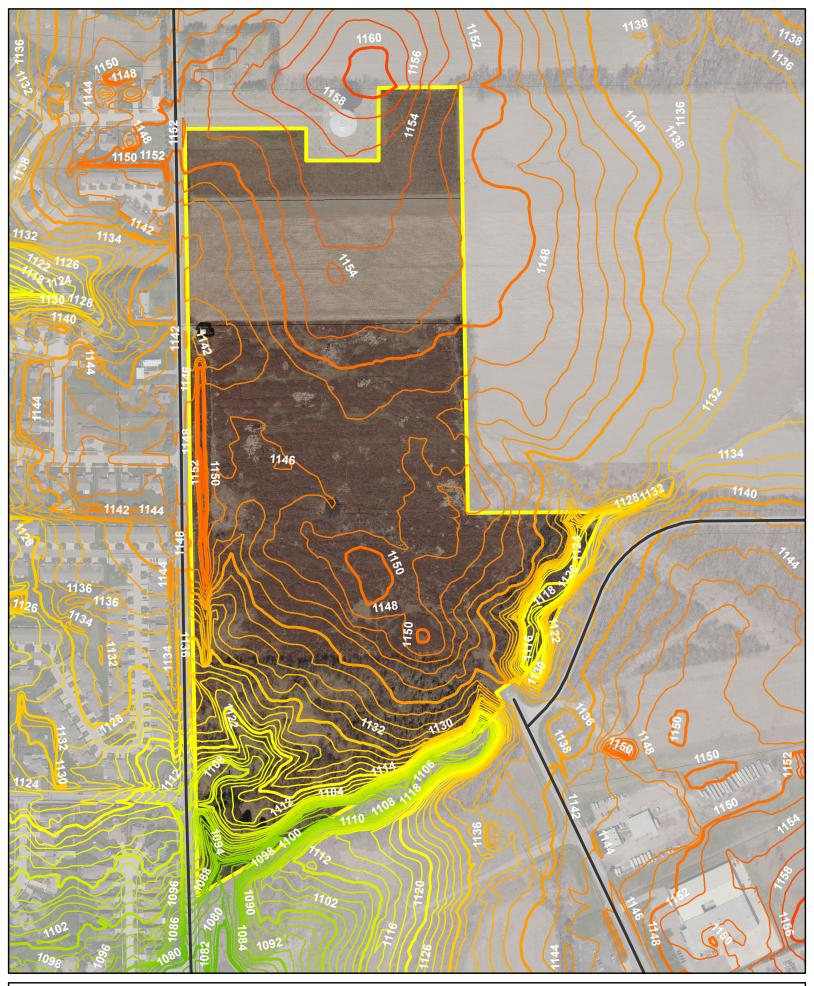
Nearest Highways	<b>SR 585</b> (0.2 miles)
	<b>US 30/250</b> (4miles)
	<b>I-71S</b> (31 miles)
	<b>I-71N</b> (14 miles)
	<b>I-76E</b> (20 miles)
	<b>I-77S</b> (30 miles)
<b>Nearest Airports</b>	<b>CAK</b> (38.5 miles / 43 mins)
	<b>CLE</b> (49.7 miles / 54 mins)
	<b>CMH</b> (101 miles / 96 mins)
Nearest Rail	WE (26 miles)
Intermodal	CN (20 miles)
	NFS (50 miles)
	CSX (60 miles)
Nearest Port	Cleveland Harbor (55 m)

# Workforce & Community Support

Population within 50 minute drive	2,363,425
Workforce/Talent within 50 min drive	1,236,683
Percent of Wayne County workforce in manufacturing	30.5%
Community Support Available for projects with significant job creation and JobsOhio support.	CRA, EZ, TIF, Sales Tax Exempt., L-JCTC, Grant assistance.



The City of Wooster supports expansion projects with phased approvals and 24/7 access for permitting to speed construction schedules in order to meet critical timelines.



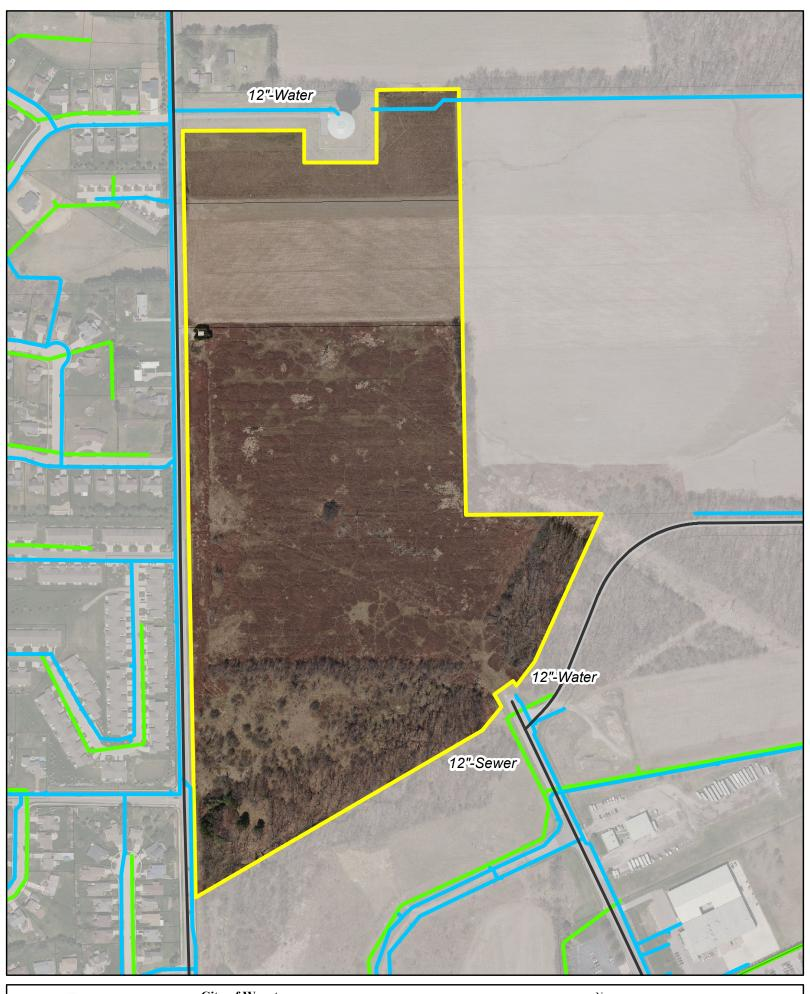


City of Wooster: Economic Development - GIS Utility Map - Gas

Hypsography: Listed

Floodplain: None



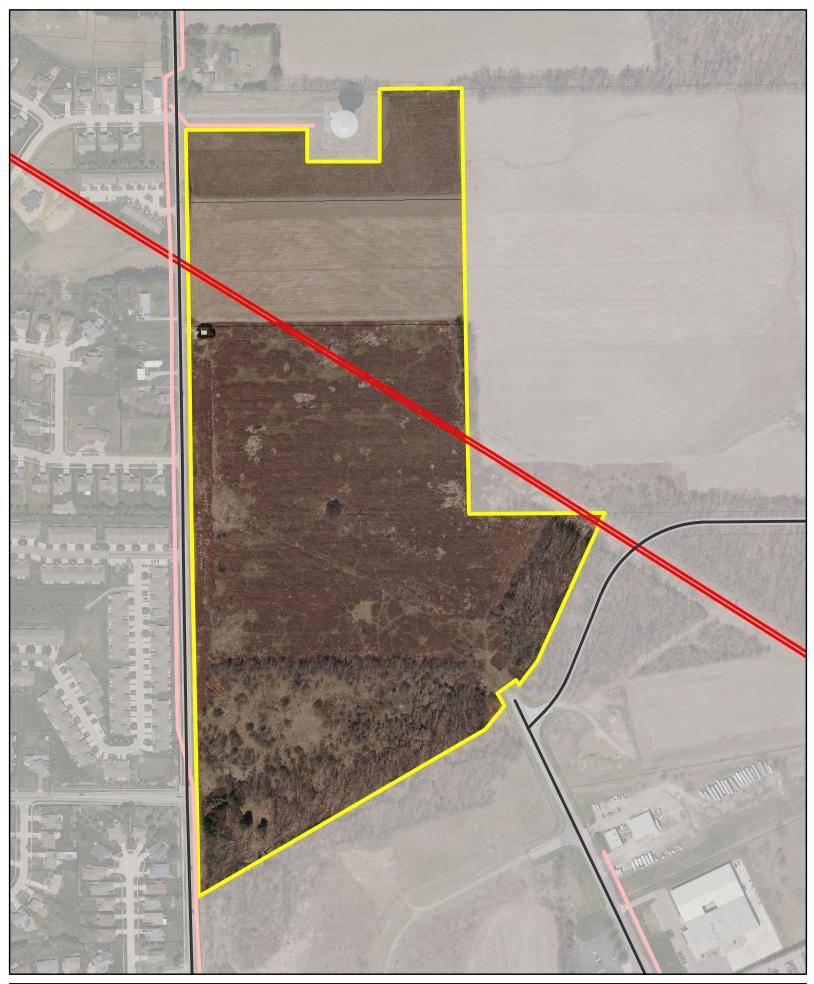




City of Wooster: Economic Development - GIS Utility Map - Water





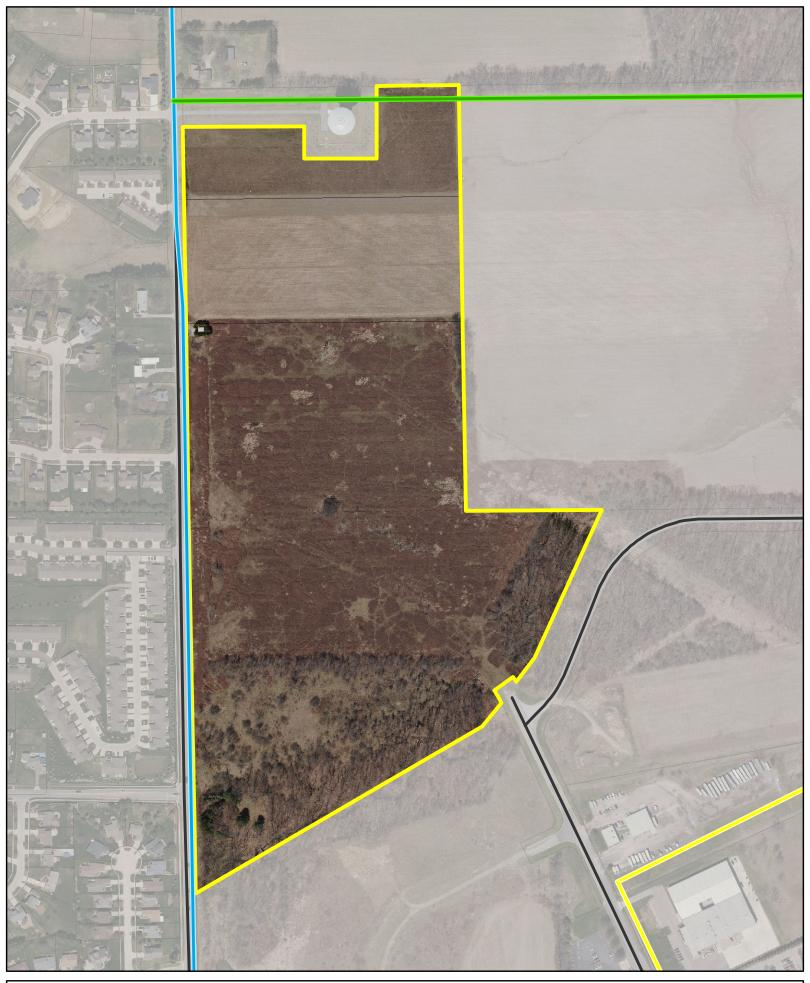




City of Wooster: Economic Development - GIS Utility Map - Electric









City of Wooster:

Economic Development - GIS

Utility Map - Gas

GAS: DEO 4" Medium
DEO 6" Intermediate
DEO Intermediate

